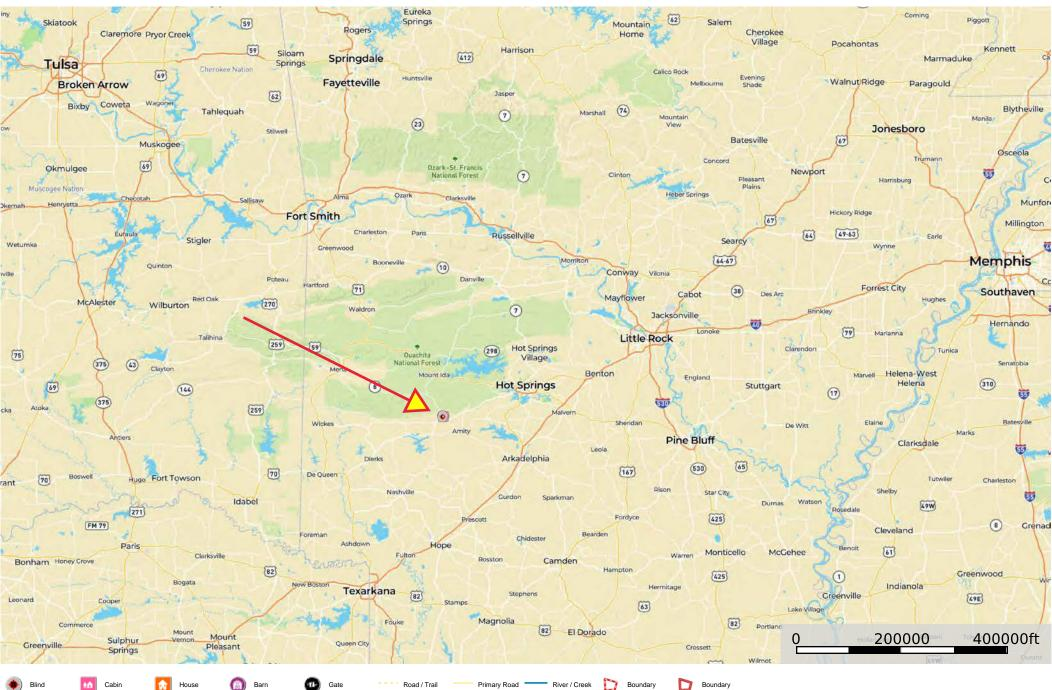
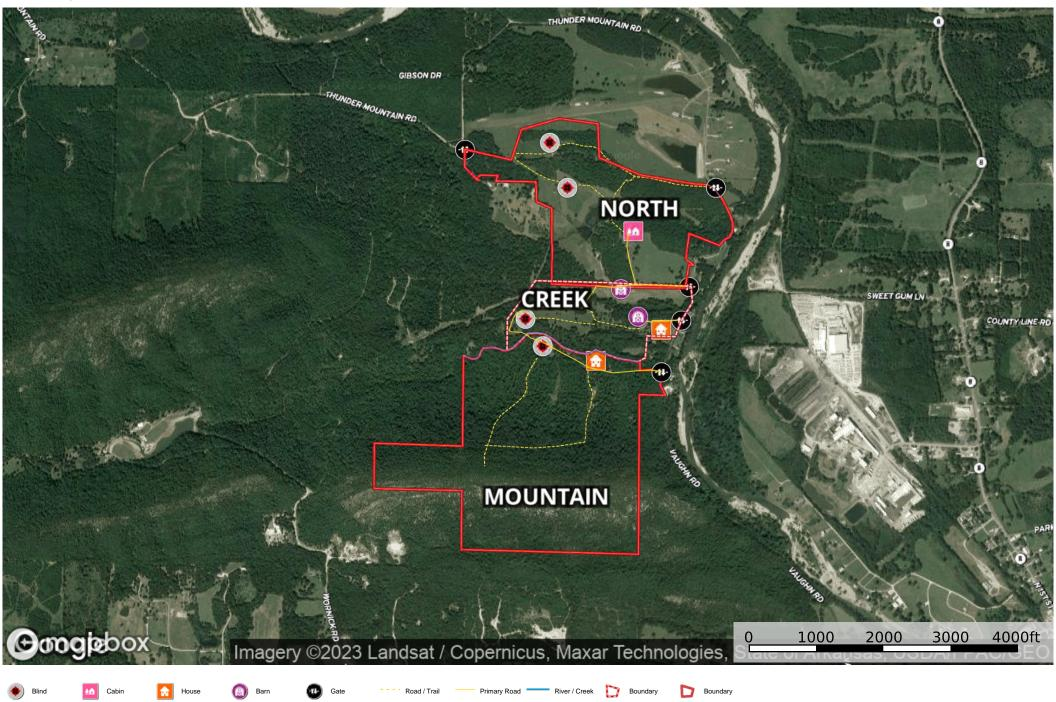
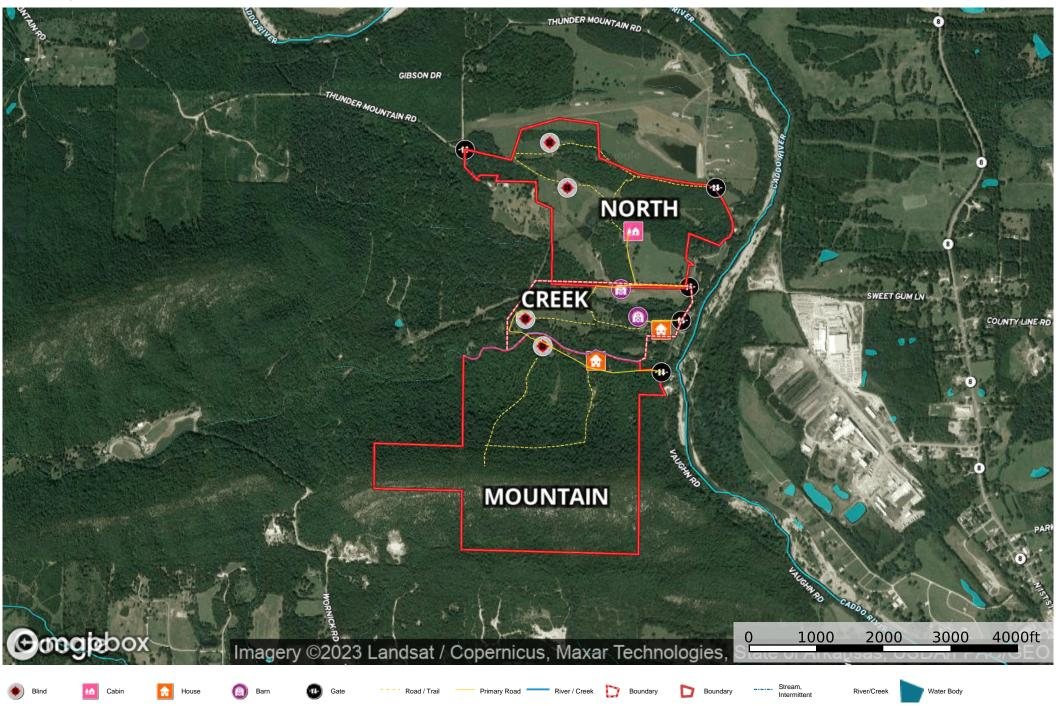
RHC - Glenwood

Arkansas, AC +/-

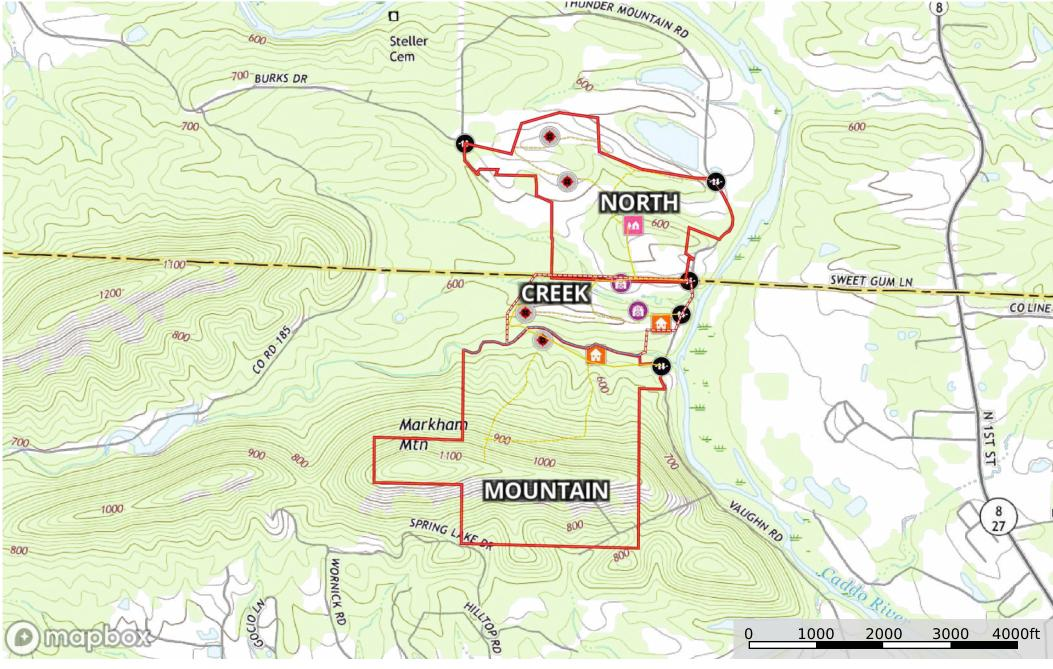












Boundary

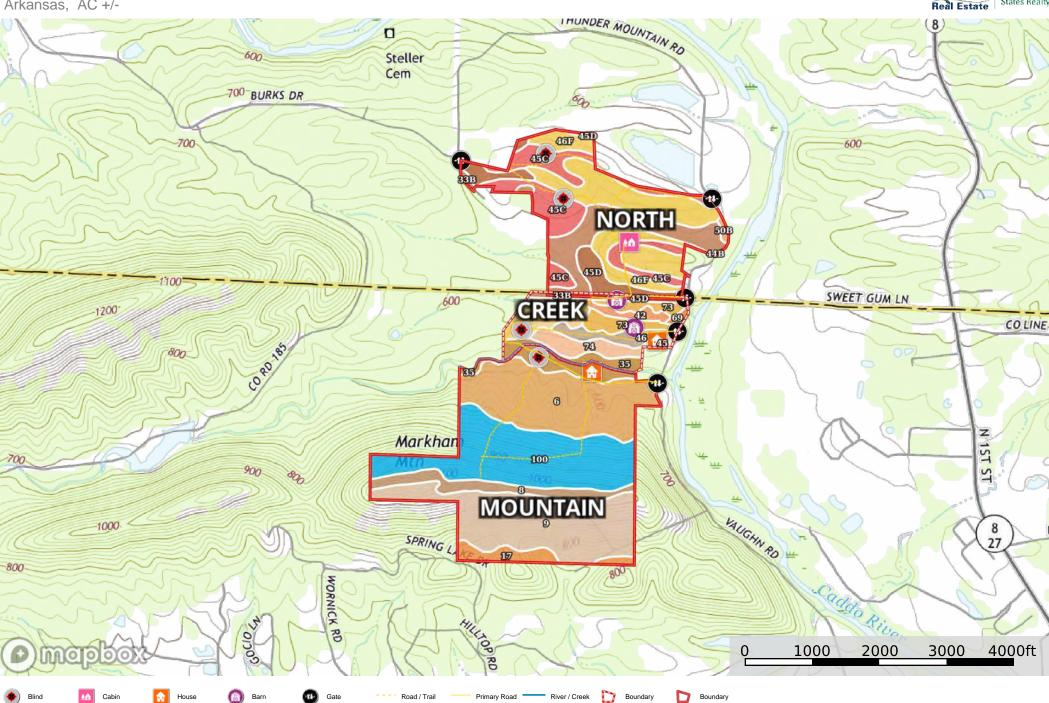
Boundary

River / Creek

Barn

Road / Trail

Primary Road



| All Polygons 377.97 ac

SOIL CODE	SOIL DESCRIPTION	ACRES	%	CPI	NCCPI	CAP
100	Yanush-Bigfork complex, 35 to 60 percent slopes, moderately eroded, very rocky, very rubbly			0	7	7s
9	Bigfork-Yanush-Rock outcrop complex, 35 to 60 percent slopes, rubbly	58.34	15.43	0	5	7e
6	Bengal-Bismarck-Yanush complex, 15 to 35 percent slopes, extremely stony	53.43	14.14	0	9	7s
46F	Sherless-Littlefir-Nashoba complex, 15 to 35 percent slopes, extremely stony	47.22	12.49	0	9	7s
45C	Sherless-Littlefir complex, 1 to 8 percent slopes	31.69	8.38	0	55	3e
33B	Mazarn silt loam, 0 to 3 percent slopes, occasionally flooded	26.78	7.09	0	55	3w
45D	Sherless-Littlefir complex, 8 to 15 percent slopes, stony	17.32	4.58	0	50	6e
35	Kenn-Ceda complex, 0 to 3 percent slopes, frequently flooded		4.24	0	38	5w
8	Bigfork-Rock outcrop complex, 3 to 15 percent slopes, extremely stony		3.69	0	22	7s
72	Sherless-Littlefir complex, 1 to 8 percent slopes	10.35	2.74	0	55	3e
73	Sherless-Littlefir-Nashoba complex, 8 to 15 percent slopes	10.28	2.72	0	55	6e
17	Carnasaw-Sherwood-Zafra complex, 35 to 60 percent slopes, extremely stony		2.23	0	10	7s
74	Sherless-Littlefir-Nashoba complex, 15 to 35 percent slopes	8.22	2.17	0	44	6s
46	Mena silt loam, 1 to 6 percent slopes	6.69	1.77	0	81	3e
42	Mazarn silt loam, 0 to 3 percent slopes, occasionally flooded	5.17	1.37	0	59	3w
45	Mena gravelly silt loam, 6 to 12 percent slopes	1.38	0.37	0	78	4e
69	Riverwash-Ceda complex, 0 to 3 percent slopes, frequently flooded	1.01	0.27	0	15	7w
50B	Speer fine sandy loam, 0 to 2 percent slopes, occasionally flooded	0.88	0.23	0	76	2w
44B	Riverwash-Ceda complex, 0 to 3 percent slopes, frequently flooded	0.14	0.04	0	15	7w
2	Avilla fine sandy loam, 1 to 6 percent slopes	0.03	0.01	0	73	3e
TOTALS		377.9 7(*)	100%	-	24.45	5.94

^(*) Total acres may differ in the second decimal compared to the sum of each acreage soil. This is due to a round error because we only show the acres of each soil with two decimal.

Boundary 54.4 ac

SOIL CODE	SOIL DESCRIPTION	ACRES	%	CPI	NCCPI	CAP
72	Sherless-Littlefir complex, 1 to 8 percent slopes	10.35	19.03	0	55	3e
73	Sherless-Littlefir-Nashoba complex, 8 to 15 percent slopes	10.28	18.9	0	55	6e
74	Sherless-Littlefir-Nashoba complex, 15 to 35 percent slopes	8.22	15.11	0	44	6s
46	Mena silt loam, 1 to 6 percent slopes	6.69	12.3	0	81	3e
35	Kenn-Ceda complex, 0 to 3 percent slopes, frequently flooded	6.31	11.6	0	38	5w

42	Mazarn silt loam, 0 to 3 percent slopes, occasionally flooded	5.17	9.51	0	59	3w
45D	Sherless-Littlefir complex, 8 to 15 percent slopes, stony	3.02	5.55	0	50	6e
33B	Mazarn silt loam, 0 to 3 percent slopes, occasionally flooded	1.94	3.57	0	55	3w
45	Mena gravelly silt loam, 6 to 12 percent slopes	1.38	2.54	0	78	4e
69	Riverwash-Ceda complex, 0 to 3 percent slopes, frequently flooded	1.01	1.86	0	15	7w
2	Avilla fine sandy loam, 1 to 6 percent slopes	0.03	0.06	0	73	3e
TOTALS		54.4(*)	100%	1	54.53	4.52

^(*) Total acres may differ in the second decimal compared to the sum of each acreage soil. This is due to a round error because we only show the acres of each soil with two decimal.

| Boundary 204.5 ac

SOIL CODE	SOIL DESCRIPTION	ACRES	%	СРІ	NCCPI	CAP
100	Yanush-Bigfork complex, 35 to 60 percent slopes, moderately eroded, very rocky, very rubbly	60.63	29.65	0	7	7s
9	Bigfork-Yanush-Rock outcrop complex, 35 to 60 percent slopes, rubbly	58.34	28.53	0	5	7e
6	Bengal-Bismarck-Yanush complex, 15 to 35 percent slopes, extremely stony	53.43	26.13	0	9	7s
8	Bigfork-Rock outcrop complex, 3 to 15 percent slopes, extremely stony	13.96	6.83	0	22	7s
35	Kenn-Ceda complex, 0 to 3 percent slopes, frequently flooded	9.71	4.75	0	38	5w
17	Carnasaw-Sherwood-Zafra complex, 35 to 60 percent slopes, extremely stony	8.43	4.12	0	10	7s
TOTALS		204.5(100%	-	9.57	6.91

^(*) Total acres may differ in the second decimal compared to the sum of each acreage soil. This is due to a round error because we only show the acres of each soil with two decimal.

| Boundary 119.07 ac

SOIL CODE	SOIL DESCRIPTION	ACRES	%	СРІ	NCCPI	CAP
46F	Sherless-Littlefir-Nashoba complex, 15 to 35 percent slopes, extremely stony		39.65	0	9	7s
45C	Sherless-Littlefir complex, 1 to 8 percent slopes	31.69	26.61	0	55	3e
33B	Mazarn silt loam, 0 to 3 percent slopes, occasionally flooded	24.84	20.86	0	55	3w
45D	Sherless-Littlefir complex, 8 to 15 percent slopes, stony	14.3	12.01	0	50	6e
50B	Speer fine sandy loam, 0 to 2 percent slopes, occasionally flooded	0.88	0.74	0	76	2w
44B	Riverwash-Ceda complex, 0 to 3 percent slopes, frequently flooded	0.14	0.12	0	15	7w
TOTALS		119.0 7(*)	100%	1	36.26	4.94

^(*) Total acres may differ in the second decimal compared to the sum of each acreage soil. This is due to a round error because we only show the acres of each soil with two decimal.

Capability Legend

Increased Limitations and Hazards

Decreased Adaptability and Freedom of Choice Users

Land, Capability								
	1	2	3	4	5	6	7	8
'Wild Life'								
Forestry		•						
Limited								
Moderate								
Intense								
Limited								
Moderate								
Intense								
Very Intense	•							

Grazing Cultivation

- (c) climatic limitations (e) susceptibility to erosion
- (s) soil limitations within the rooting zone (w) excess of water