(534)

Nine Forks

20

berly

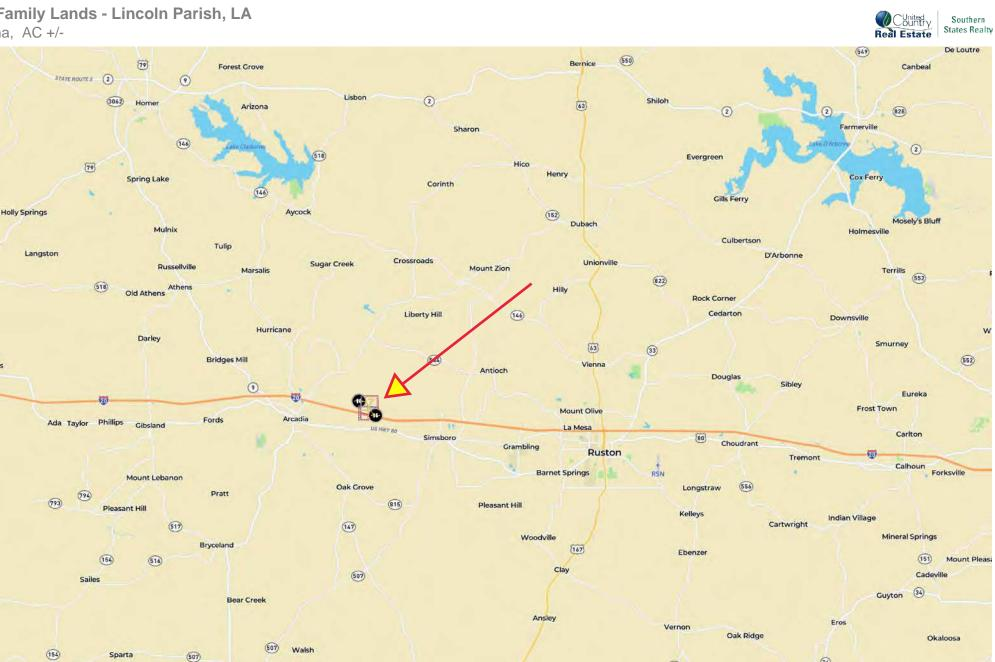
yeburg

Lawhon

Jamestown

(516)

rmantown



Quitman

Hilltop

(155)

(155)

Mount Olive

Bienville

6

Liberty Hill



20000

-

0

Г

Saint Rest

(34)

40000

60000

80000ft

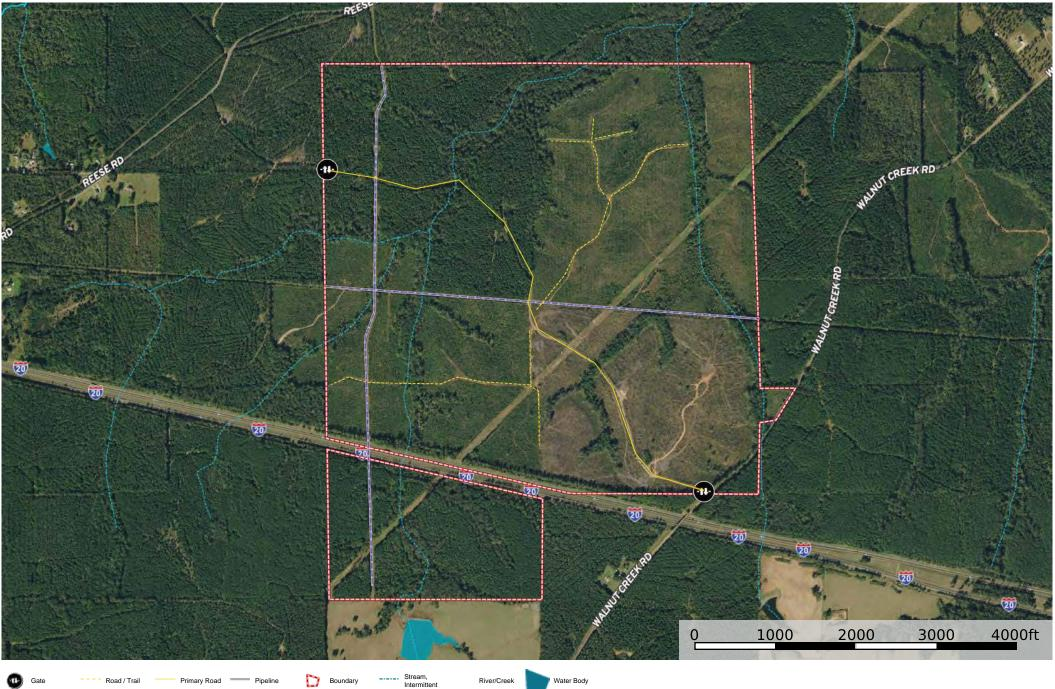




🔮 Gate 🛛 😳 Road / Trail 🦳 Primary Road 💷 Pipeline 🏠 Boundary





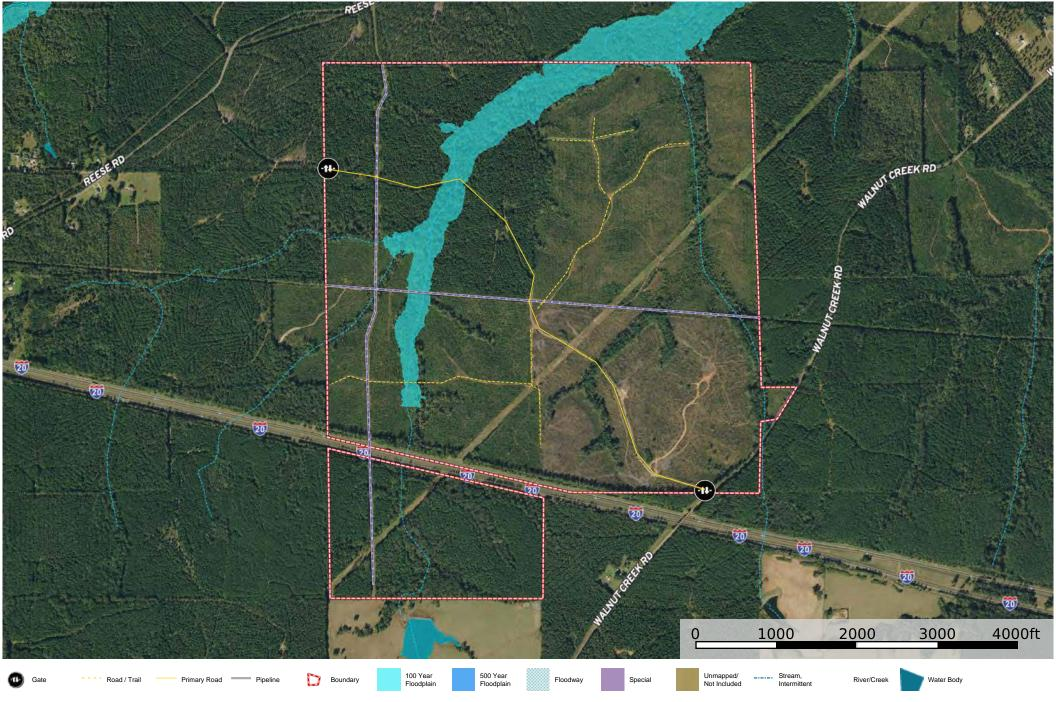


United Country - Southern States RealtyP: (601) 250-0017Southern States Realty.com4124 Highway 24 West, McComb, MS 39648



The information contained herein was obtained from sources deemed to be reliable. Land id<sup>™</sup> Services makes no warranties or guarantees as to the completeness or accuracy thereof.

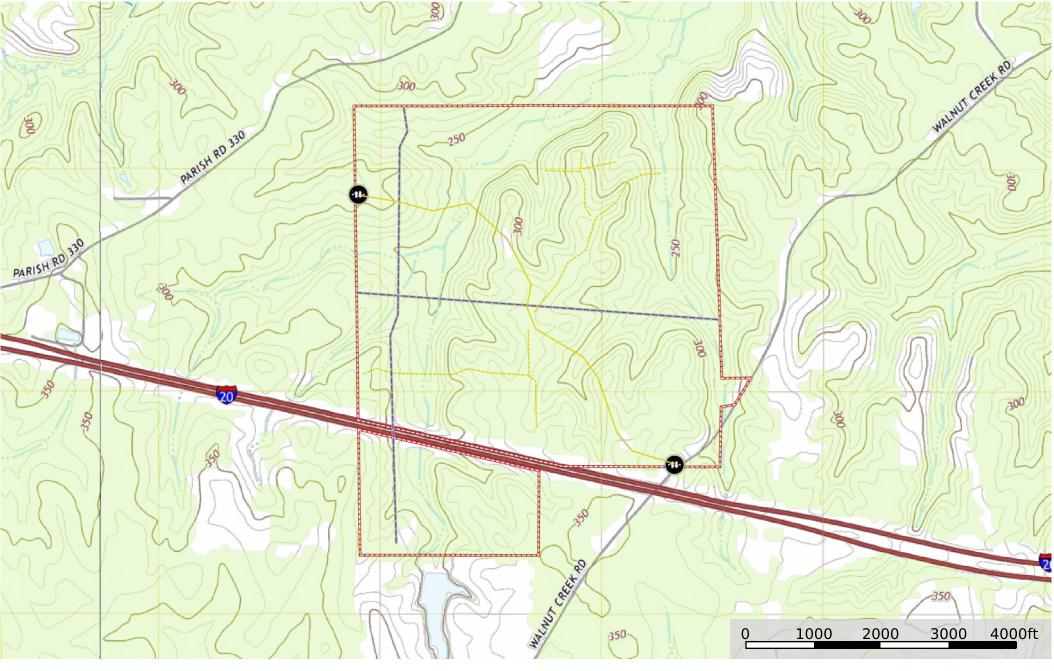






The information contained herein was obtained from sources deemed to be reliable. Land id<sup>™</sup> Services makes no warranties or guarantees as to the completeness or accuracy thereof.





United Country - Southern States RealtyP: (601) 250-0017SouthernStatesRealty.com4124 Highway 24 West, McComb, MS 39648

Pipeline

Primary Road

D Boundary

Gate

- - Road / Trail







🔟 Gate 🛛 😳 Road / Trail 🦳 Primary Road 💷 Pipeline 🎦 Boundary



## | D All Polygons 729.32 ac

SOIL CODE	SOIL DESCRIPTION	ACRES	%	CPI	NCCPI	CAP
DRF	Darley-Sacul association, 12 to 30 percent slopes	222.7 3	30.54	0	54	6e
DRE	Darley gravelly fine sandy loam, 5 to 12 percent slopes	188.2 6	25.81	0	51	6e
DrC	DrC Darley gravelly fine sandy loam, 1 to 5 percent slopes		21.88	0	52	3e
IUA	luka-Dela complex, 0 to 1 percent slopes, frequently flooded	135.2 8	18.55	0	65	2w
AnB	Angie very fine sandy loam, 1 to 3 percent slopes	16.24	2.23	0	76	2e
MhC	Mahan fine sandy loam, 1 to 5 percent slopes	6.74	0.92	0	74	3e
BoC	Bowie fine sandy loam, 1 to 5 percent slopes	0.48	0.07	0	80	3e
TOTALS		729.3 2(*)	100%	-	55.52	4.48

(\*) Total acres may differ in the second decimal compared to the sum of each acreage soil. This is due to a round error because we only show the acres of each soil with two decimal.

## | 🗁 Boundary 634.51 ac

SOIL CODE	SOIL DESCRIPTION	ACRES	%	CPI	NCCPI	CAP
DRF	Darley-Sacul association, 12 to 30 percent slopes	222.7 3	35.1	0	54	6e
DrC	Darley gravelly fine sandy loam, 1 to 5 percent slopes	152.7 4	24.07	0	52	3e
DRE	Darley gravelly fine sandy loam, 5 to 12 percent slopes	130.1 3	20.51	0	51	6e
IUA	luka-Dela complex, 0 to 1 percent slopes, frequently flooded	121.6 9	19.18	0	65	2w
MhC	Mahan fine sandy loam, 1 to 5 percent slopes	6.74	1.06	0	74	3e
BoC	Bowie fine sandy loam, 1 to 5 percent slopes	0.48	0.08	0	80	3e
TOTALS		634.5 1(*)	100%	-	55.24	4.48

(\*) Total acres may differ in the second decimal compared to the sum of each acreage soil. This is due to a round error because we only show the acres of each soil with two decimal.

## | 🗁 Boundary 94.81 ac

SOIL CODE	SOIL DESCRIPTION	ACRES	%	CPI	NCCPI	CAP
DRE	Darley gravelly fine sandy loam, 5 to 12 percent slopes	58.13	61.32	0	51	6e
AnB	Angie very fine sandy loam, 1 to 3 percent slopes	16.24	17.13	0	76	2e
IUA	luka-Dela complex, 0 to 1 percent slopes, frequently flooded	13.59	14.34	0	65	2w
DrC	Darley gravelly fine sandy loam, 1 to 5 percent slopes	6.85	7.23	0	52	3e
TOTALS		94.81( *)	100%	-	57.37	4.52

(\*) Total acres may differ in the second decimal compared to the sum of each acreage soil. This is due to a round error because we only show the acres of each soil with two decimal.

## **Capability Legend**

Increased Limitations and Hazards

Decreased Adaptability and Freedom of Choice Users

Land, Capability								
	1	2	3	4	5	6	7	8
'Wild Life'								
Forestry		•			•		•	
Limited					+	+		
Moderate		•						
Intense			+					
Limited		•						
Moderate	•	•						
Intense								
Very Intense								

- (c) climatic limitations (e) susceptibility to erosion
- (s) soil limitations within the rooting zone (w) excess of water