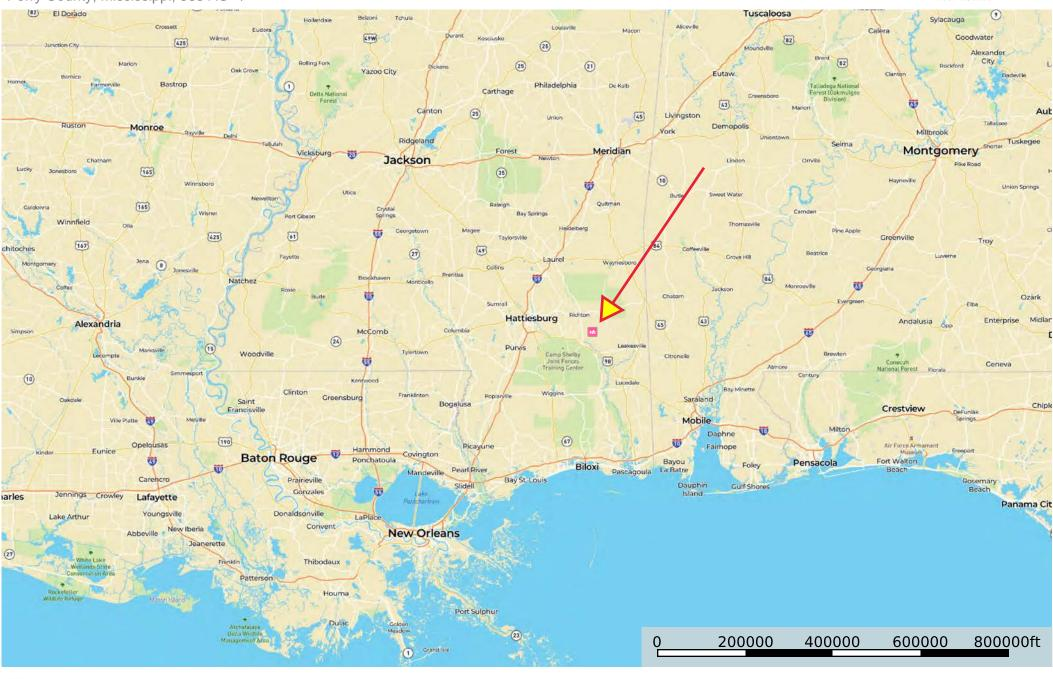
## 365 Acres - Hintonville Rd - Perry Co.

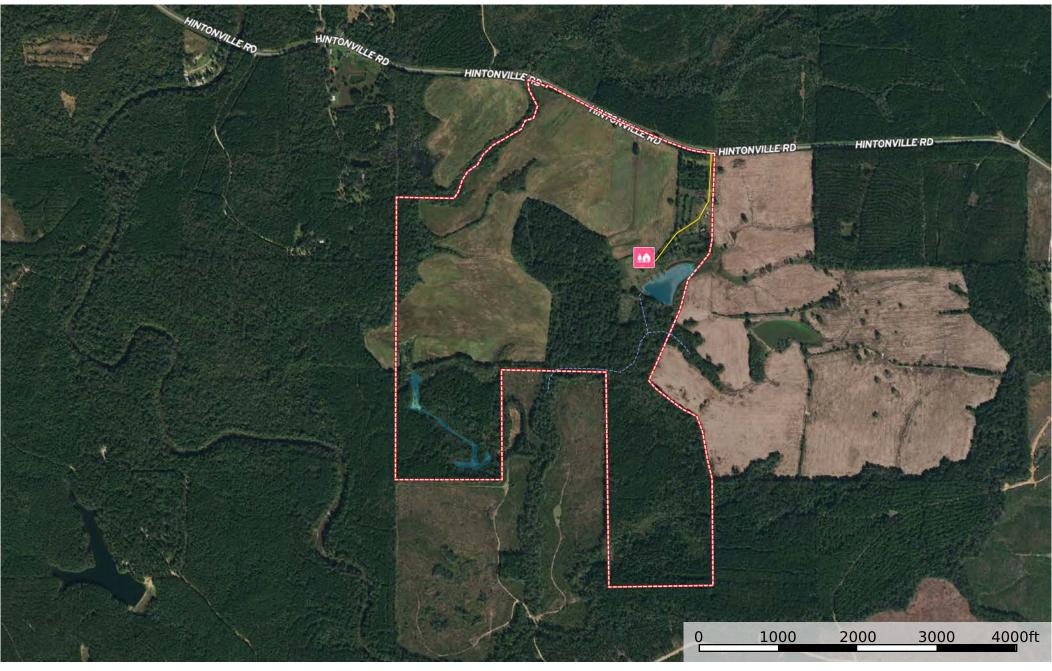
Perry County, Mississippi, 365 AC +/-



The information contained herein was obtained from sources

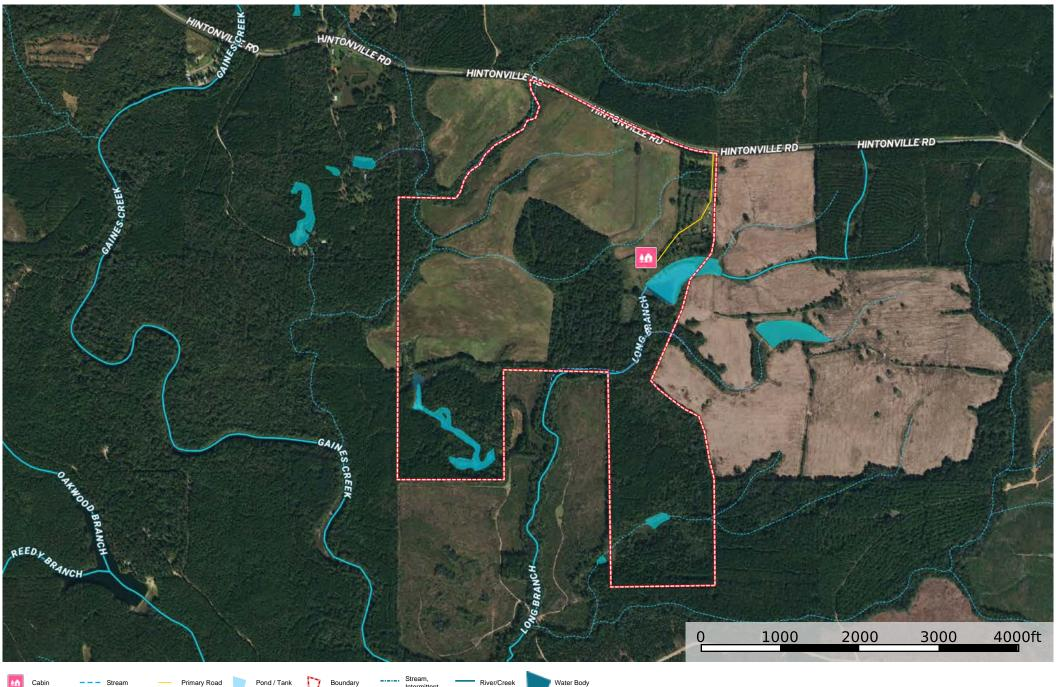


Pond / Tank

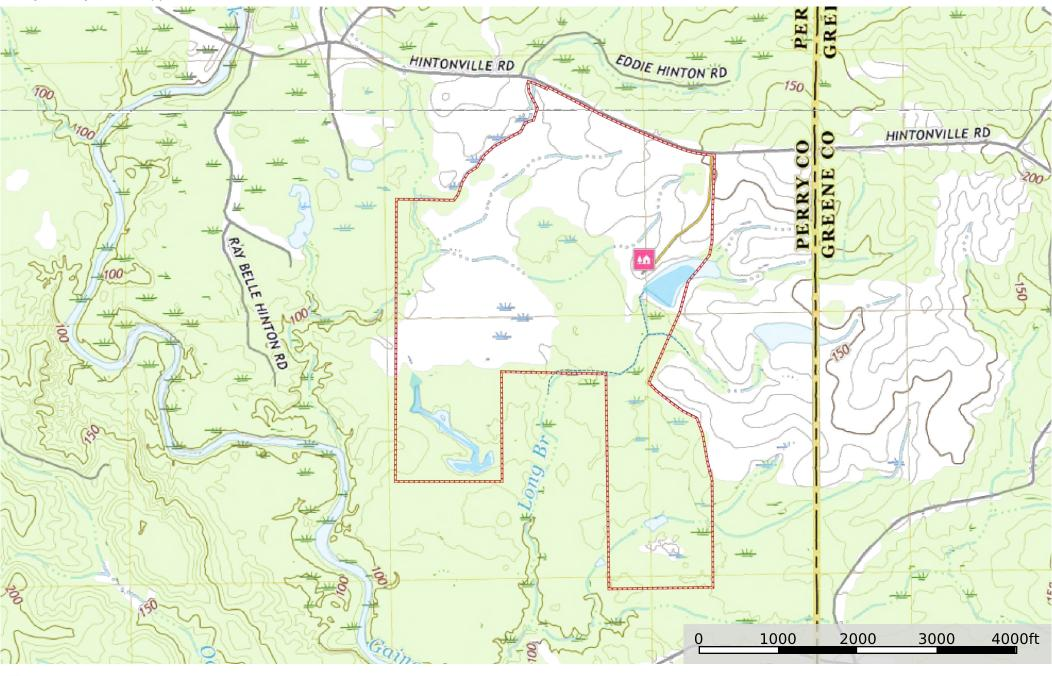


Pond / Tank Doundary





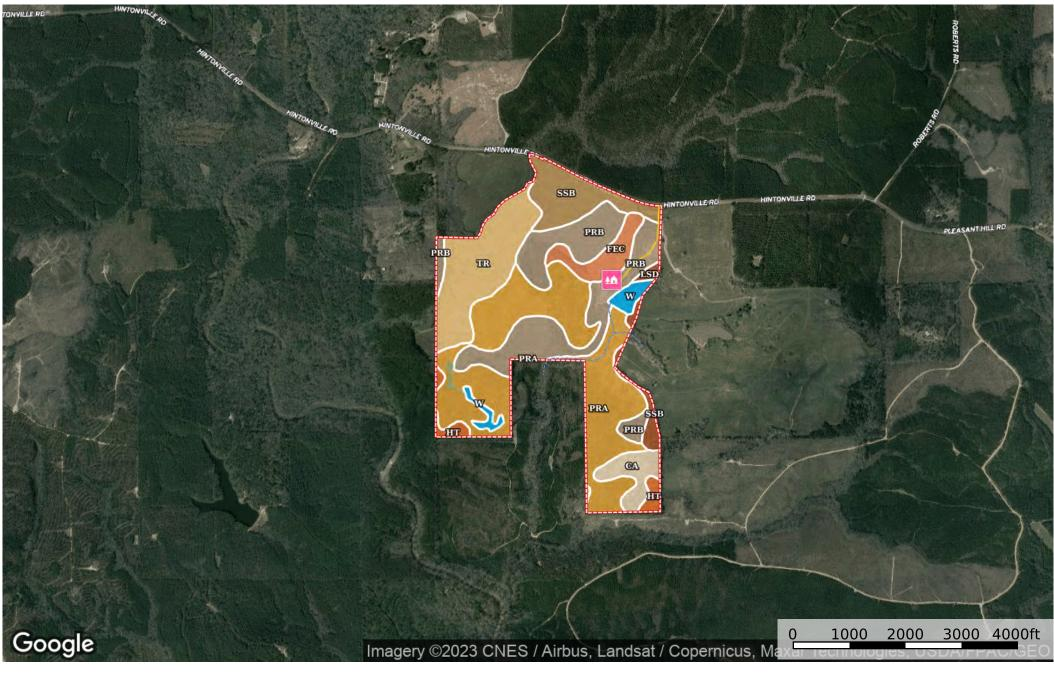




Primary Road

Boundary

Pond / Tank



## | Boundary 363.4 ac

SOIL CODE	SOIL DESCRIPTION	ACRES	%	СРІ	NCCPI	CAP
PrA	Prentiss fine sandy loam, 0 to 2 percent slopes	131.6 8	36.24	0	45	2w
PrB	Prentiss fine sandy loam, 2 to 5 percent slopes	84.0	23.12	0	44	2e
Tr	Trebloc silt loam, 0 to 1 percent slopes, frequently flooded	56.97	15.68	0	57	5w
SsB	Susquehanna fine sandy loam, 2 to 5 percent slopes	31.77	8.74	0	45	4e
FeC	Freest fine sandy loam, 2 to 5 percent slopes	17.48	4.81	0	53	3e
Ca	Cahaba-Annemaine complex, 0 to 2 percent slopes, rarely flooded	15.57	4.28	0	51	2e
LsD	Lorman-Freest-Susquehanna complex, 5 to 15 percent slopes	9.2	2.53	0	51	6e
W	Water	8.85	2.44	0	1	-
Ht	Harleston-Trebloc complex, 0 to 2 percent slopes, rarely flooded	7.88	2.17	0	51	2e
TOTALS		363.4( *)	100%	1	46.48	2.81

<sup>(\*)</sup> Total acres may differ in the second decimal compared to the sum of each acreage soil. This is due to a round error because we only show the acres of each soil with two decimal.



- (c) climatic limitations (e) susceptibility to erosion
- (s) soil limitations within the rooting zone (w) excess of water