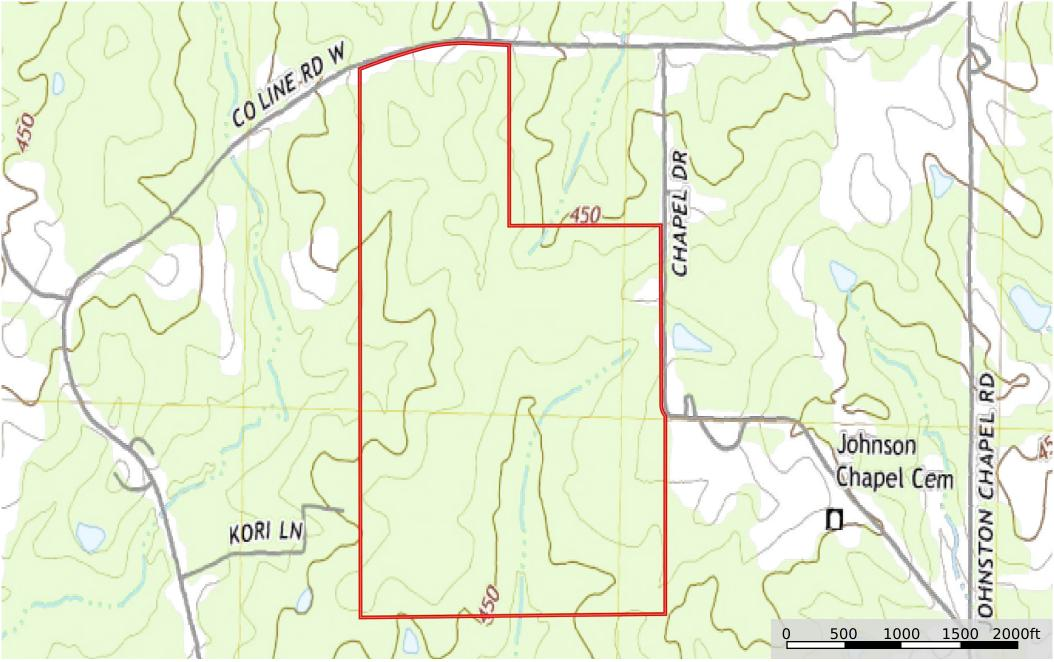


Water Body

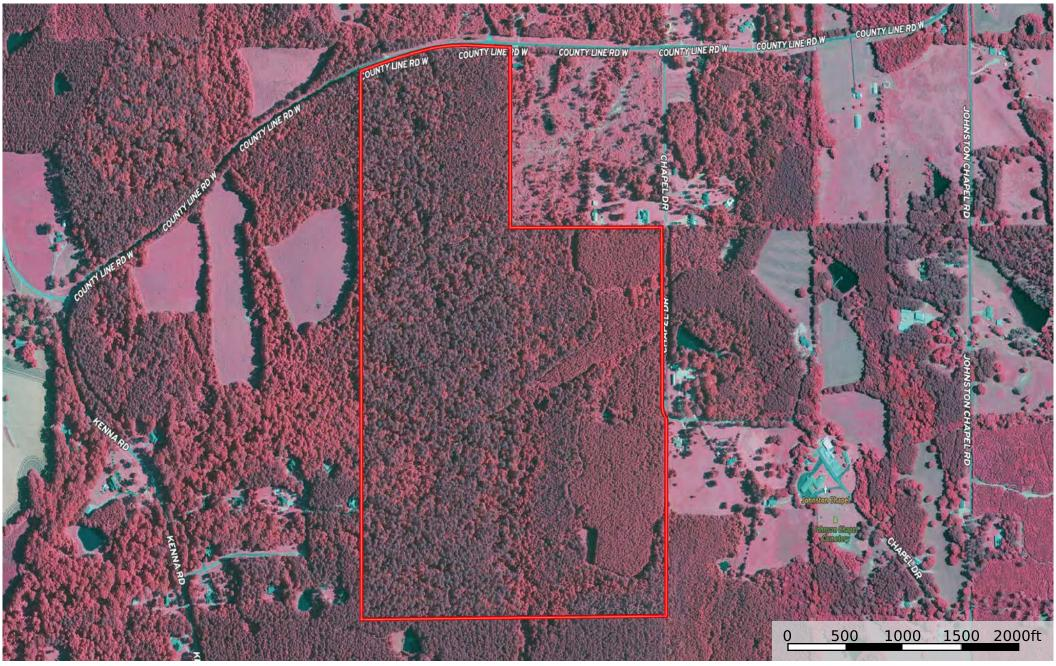
River/Creek







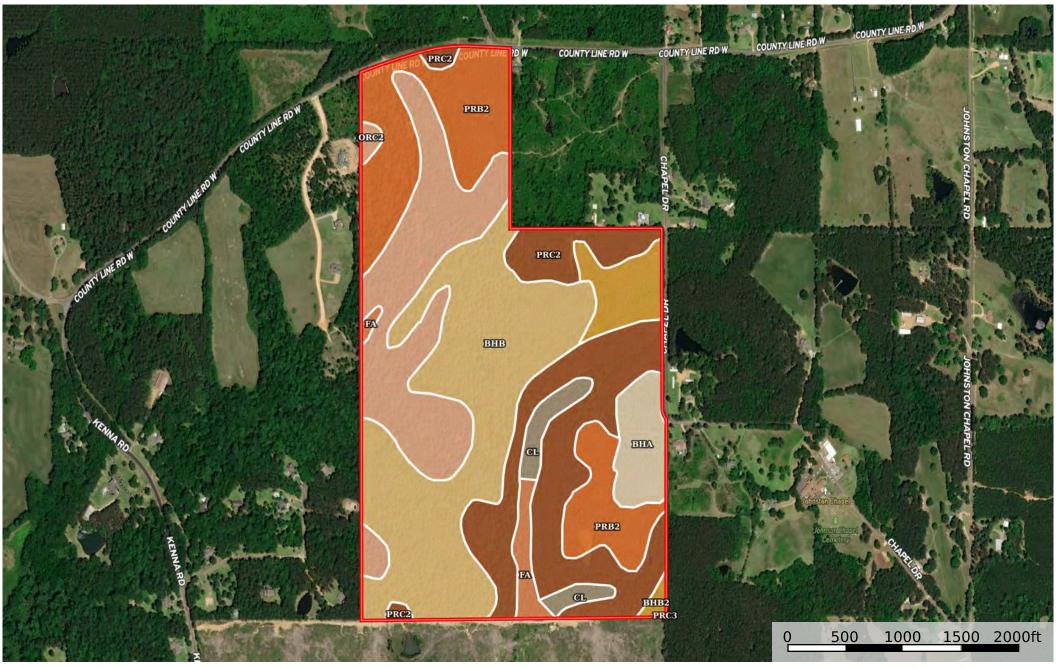














| Boundary 198.67 ac

SOIL CODE	SOIL DESCRIPTION	ACRES	%	СРІ	NCCPI	CAP
BhB	Brookhaven silt loam, 2 to 5 percent slopes (bude)	57.79	29.09	0	67	3e
PrC2	Providence silt loam, 5 to 8 percent slopes, eroded	44.07	22.18	0	28	3e
OrC2	Ora-Ruston complex, 5 to 8 percent slopes, eroded	36.59	18.42	0	41	3e
PrB2	Providence silt loam, 2 to 5 percent slopes, eroded	34.57	17.4	0	28	2e
BhB2	Brookhaven silt loam, 2 to 5 percent slopes, eroded (bude)	8.49	4.27	0	63	3e
BhA	Brookhaven silt loam, 0 to 2 percent slopes (bude)	8.25	4.15	0	68	2w
CI	Collins silt loam, local alluvium	4.94	2.49	0	75	2w
Fa	Falaya silt loam	3.96	1.99	0	70	2w
PrC3	Providence silt loam, 5 to 8 percent slopes, severely eroded	0.01	0.01	0	32	4e
TOTALS		198.6 7(*)	100%	1	46.9	2.74

(*) Total acres may differ in the second decimal compared to the sum of each acreage soil. This is due to a round error because we only show the acres of each soil with two decimal.

