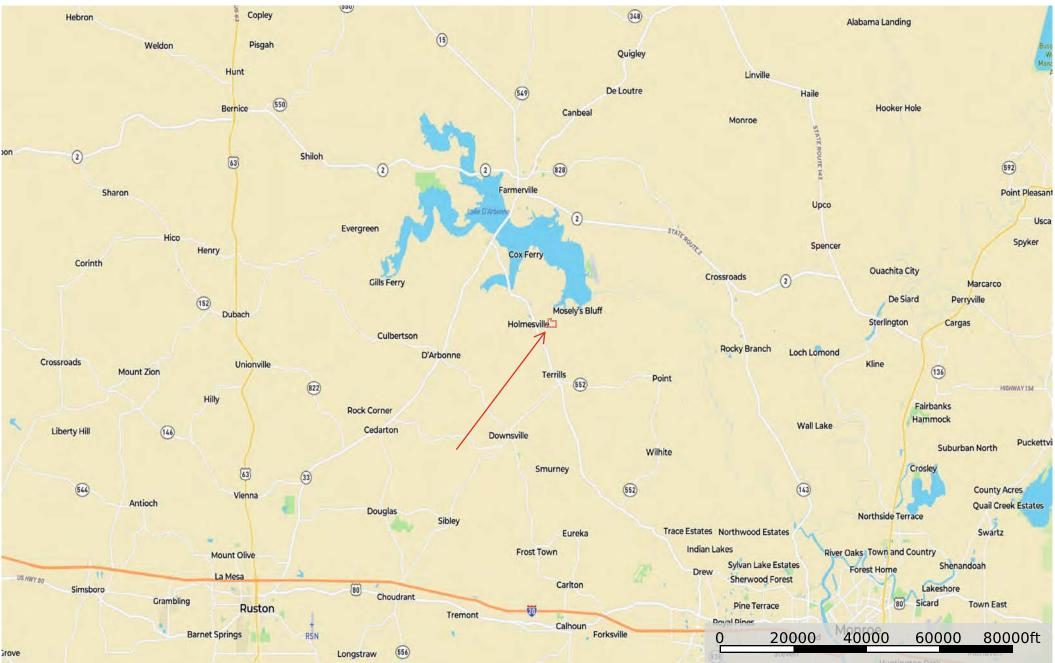
Cox Timber 85E

Louisiana, AC +/-



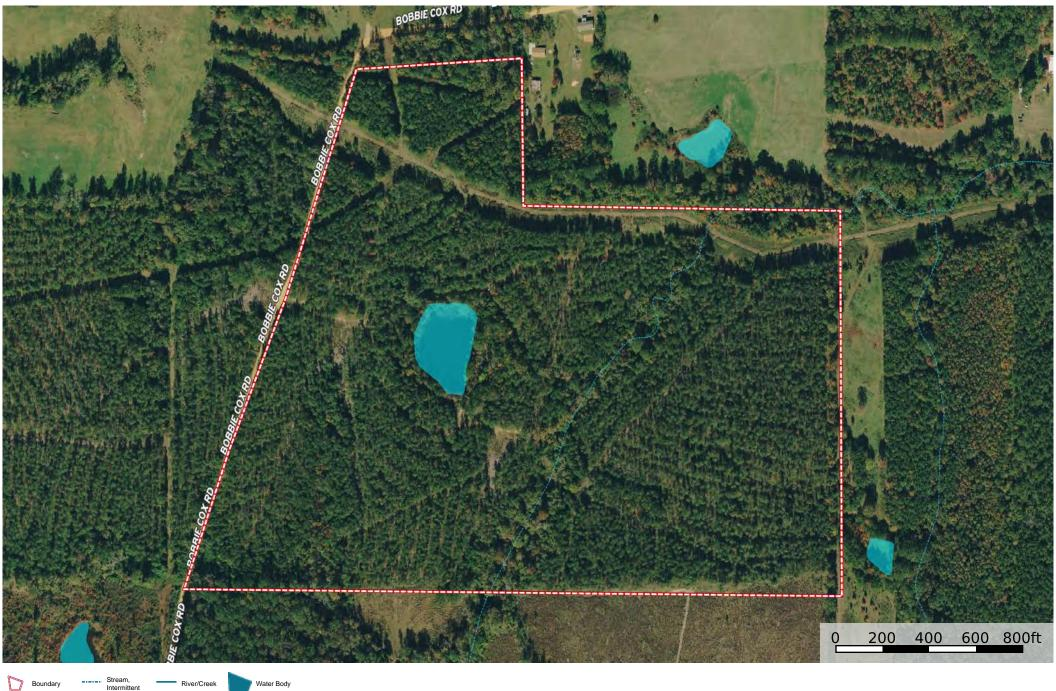






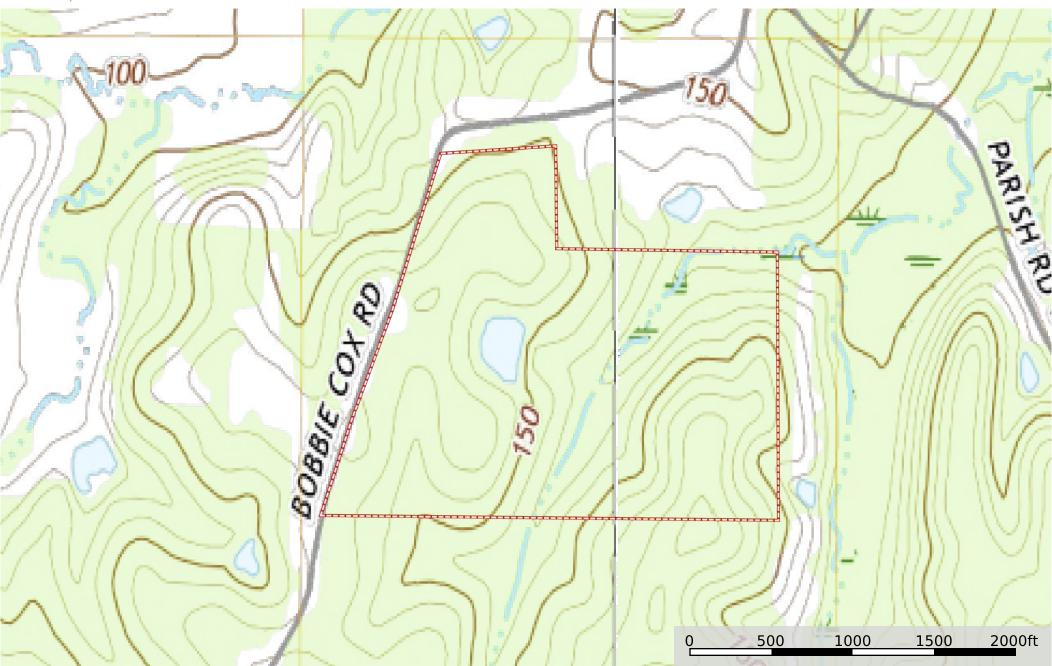






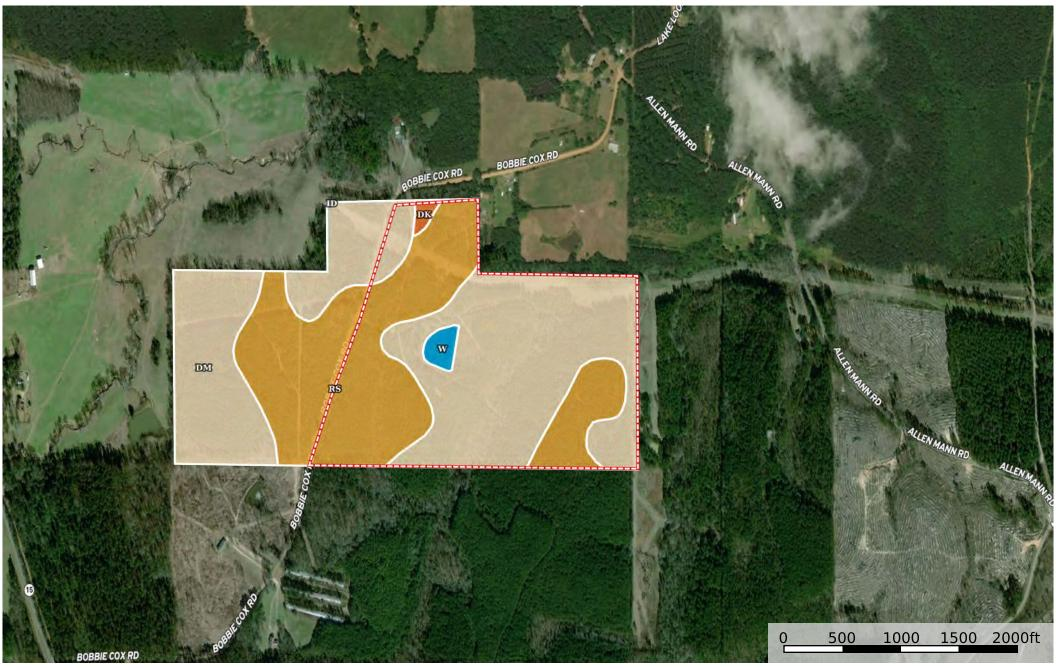
River/Creek

Water Body











| Boundary 134.77 ac

SOIL CODE	SOIL DESCRIPTION	ACRES	%	СРІ	NCCPI	CAP
DM	Darley gravelly fine sandy loam, 5 to 12 percent slopes	79.77	59.19	0	51	6e
Rs	Ruston fine sandy loam, 1 to 5 percent slopes	52.65	39.07	0	70	3e
W	Water	1.52	1.13	0	ı	8
Dk	Darley gravelly fine sandy loam, 1 to 5 percent slopes	0.8	0.59	0	52	3e
ID	luka-Dela complex, 0 to 1 percent slopes, frequently flooded	0.03	0.02	0	65	2w
TOTALS		134.7 7(*)	100%	1	57.86	4.83

(*) Total acres may differ in the second decimal compared to the sum of each acreage soil. This is due to a round error because we only show the acres of each soil with two decimal.

